



# Sunrise Township with Primary Fire and Mutual Aid

## Legend

-  Fire Department
-  Mutual Aid

Date: 3/13/2014

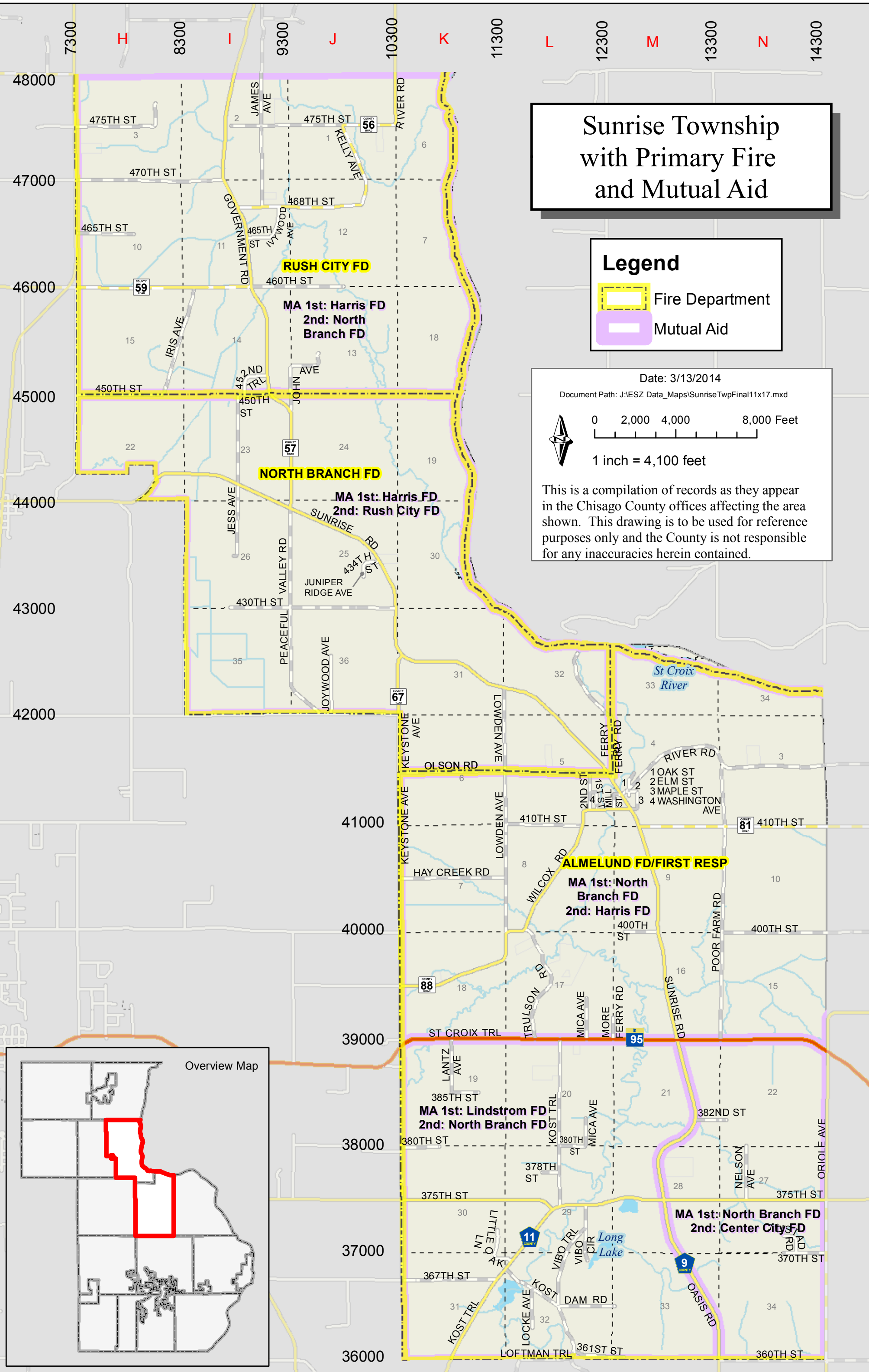
Document Path: J:\ESZ Data\_Maps\SunriseTwpFinal11x17.mxd



0 2,000 4,000 8,000 Feet

1 inch = 4,100 feet

This is a compilation of records as they appear in the Chisago County offices affecting the area shown. This drawing is to be used for reference purposes only and the County is not responsible for any inaccuracies herein contained.



Overview Map

